

COMMONWEALTH of VIRGINIA Department of Health P O BOX 2448 RICHMOND, VA 23218

TTY 7-1-1 OR 1-800-828-1120

CHUCKATUCK CREEK Growing Area # 062 Isle of Wight County and City of Suffolk Shoreline Sanitary Survey

Date: 22 May 2023 Survey Period: June 30, 2022 – February 31, 2023 Total Number of Properties Surveyed and Samples Collected: 502 Surveyed By: E. Yeargan, J. Dickerson, T. Egerton, I. Geeson, F. Monis, L. Sakach, & C. Turner

SECTION A: GENERAL

This survey area extends from Reference Point 63 at the most prominent northeast point above the northern boundary of Ballard Marsh to Reference Point 64 at Barrel Point, including the James River shoreline between these two points, Ballard Creek, Kings Creek, Cooper Creek, Batten Bay, Ragged Island Creek, Chuckatuck Creek, Winall Creek, Muddy Cove (Smith Neck Creek), Brewers Creek (Creer Creek and Green Swamp Creek), Sleepy Lake, and all of their tributaries.

The topography of the area is characterized by a large area of marshlands extending from reference point 63 along the shoreline and continuing to the northwestern edge of Ragged Island Creek. This area exceeds one mile in width in the vicinity of Cooper Creek and Ragged Island. Elevations rise from sea level around the shoreline to a maximum of 25' near the western survey boundary.

The Chuckatuck Creek and Brewers Creek watersheds fall within City of Suffolk and Isle of Wight County. The population in Suffolk is estimated to have increased by 14% from April of 2010 from 84,585 to 98,537 as of July 2022. Data from 2021 indicate there are 39,558 housing units. 669 new building permits were issued in 2022.

The population in Isle of Wight County is estimated to have increased by 12% from April of 2010 from 35,270 to 40,151 as of July 2022. Data from 2021 show 16,761 housing units. In 2022, 514 new building permits were issued.

https://www.census.gov/quickfacts/fact/table/US/PST045221

Boating activity is moderate, with seasonal recreational boaters and commercial fishermen comprising much of the activity.

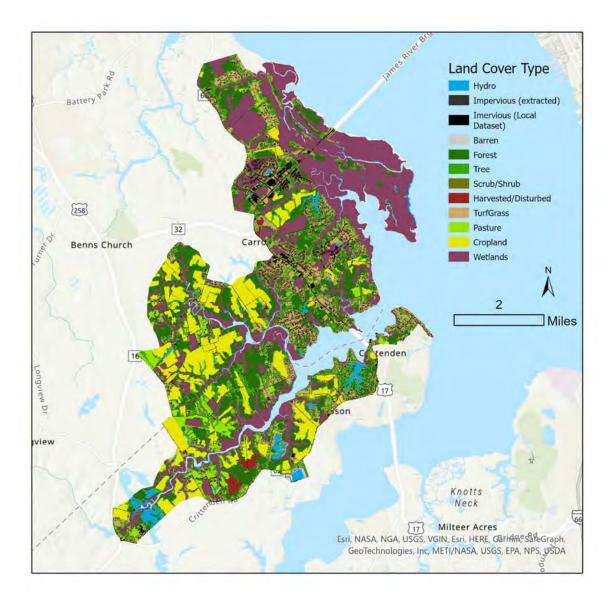
The area includes populations served by sanitary sewer (Hampton Roads Sanitation District) which is conveyed to and treated at the Nansemond Sewage Treatment facility (discharges into James River near Craney Island) as well as those with onsite sewage systems. Sewer service is generally contained to the Eastern/ downstream section of the growing area surrounding the Route 17 corridor and associated developments. Stormwater

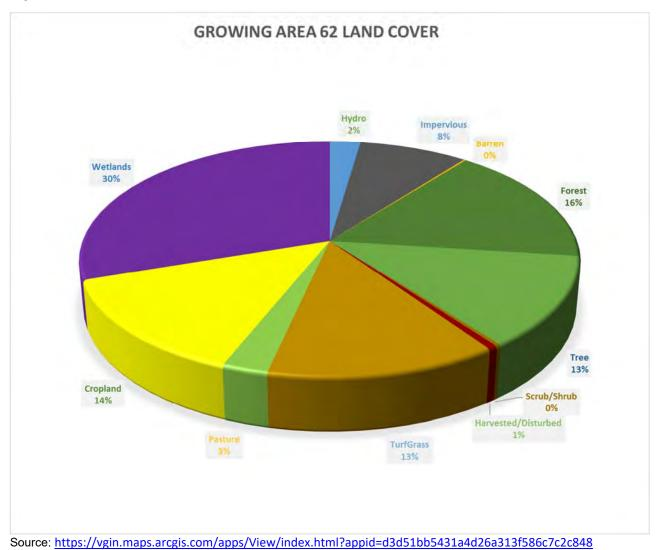


Shoreline Survey # 062 Page 2

structures also vary within the growing area. Newer residential developments, primarily in the Eastern/ downstream section include piped stormwater networks draining to outfalls, while the more rural sections of the growing area include surface runoff, open swales and ditches.

Within Growing Area 62, there are 4,316 land parcels. Land Cover data are shown below. More information about Land Cover Types can be found at the following link. https://gismaps.vdem.virginia.gov/Download/Land Cover/Land Cover Use Case Scenarios.pdf





Meteorological data indicated that 26.8" of rain fell during the survey period. A monthly breakdown follows:

| Date range | Cumulative Rainfall (inches) | Avg. Monthly rainfall (2012-2022) |
|------------|---------------------------------|--------------------------------------|
| 6/30/2022 | 0 | |
| 7/2022 | 4.54 | 5.07 |
| 8/2022 | 2.73 | 5.65 |
| 9/2022 | 3.7 | 5.35 |
| 10/2022 | 2.51 | 4.57 |
| 11/2022 | 3.28 | 3.20 |
| 12/2022 | 3.44 | 3.71 |
| 1/2023 | 3.53 | 3.90 |
| 2/2023 | 3.07 | 3.37 |

For this survey, nearshore seawater stations were established to survey the full extent of navigable waters beyond routine classification stations. Stations were created in closer proximity to the shoreline and farther upstream than routine stations and are intended to evaluate drainage entry points of potential point and nonpoint source pollution. Station data were analyzed to compare relative concentrations of fecal indicator bacteria within the waterway to identify potential onshore sources of contamination.

Hydrographic data, sampling times and range of enterococcus concentrations measured are shown in the table below. Maps of the enterococcus sampling are shown at the conclusion of this report.

| Growing Area # 62 Nearshore Sampling Rainfall in inches | | | | | | | | | | | |
|---|-------------|---------------|----------------------|---------------------|--------------------------------------|-----------|----------------------|--------------------|--|--|--|
| Sample # of dates boats | | High Tide* | Ebb Current* * | Sampling time | Enterococcus range (MPN/100ml) | Day of | Previous 24 hours | Previous 7 days | | | |
| 8/24/22 | 3 | 08:39 | 09:30 | 9:26-12:10 | <10-1,396 | 0 | 0 | 0.21 | | | |
| 9/7/22 | 1 | 07:39 | 08:44 | 9:09-11:52 | <10-1,334 | 0.01 | 0.04 | 0.04 | | | |
| 9/8/22 | 1 | 08:39 | 09:50 | 9:34-12:27 | 10-495 | 0.04 | 0.01 | 0.05 | | | |
| 9/14/22 | 1 | 13:24 | 15:08 | 11:59-12:13 | <10 | 0 | 0 | 0.94 | | | |
| 9/21/22 | 3 | 07:18 | 08:17 | 8:01-11:00 | <10-638 | 0 | 0 | 0 | | | |
| 9/22/22 | 2 | 08:07 | 09:12 | 8:24-11:27 | <10-4,106 | 0.07 | 0 | 0 | | | |
| 10/4/22 | • | 05:17• | 06:34• | 10:12 – 13:47 | 10- 14,136 | 0.13 | 0.29 | 3.59 | | | |
| 10/5/22 | • | 06:28• | 07:48• | 11:04 – 12:56 | 109 - >24,196 | 0.02 | 0.13 | 3.71 | | | |
| 10/24/22 | 1 | 09:35 | 11:16 | 11:02-12:56 | 31-1,076 | 0 | .25 | .83 | | | |
| 10/25/22 | 2 | 10:16• | 11:59• | 10:55-12:33 | <10-2,755 | 0 | 0 | .59 | | | |
| 11/28/22 | • | 13:14• | 14:52* | 9:07 – 12:40 | 109 - >24,196 | 0.00 | 0.62 | 1.31 | | | |
| 1/5/23 | 1 | 08:43• | 10:43• | 11:40 – 12:15 | <10 - 63 | 0.00 | 0.08 | 0.96 | | | |
| Total rainfa | all for nea | arshore sa | mpling peri | od (8/24/22 - 1/5/2 | 3) | - | | 13.35". | | | |

Land based outfall collections.

* High tide estimated from Pig Point NOAA Station ID 2235.

**Slack ebb current estimated from 1.8 NE of Pig Point NOAA Station ID 5201,

The Virginia Department of Environmental Quality in cooperation with Isle of Wight County and the City of Suffolk released a Water Quality Implementation Plan in 2015 for the Chuckatuck Creek and Brewers Creek Watersheds for bacterial impairments in the watershed. The plan called for the reduction of bacterial contamination through implementing agricultural (cover crop, buffers, etc.), residential (septic repairs, pet stations, etc.) and educational programs in multiple phases with a cost estimate of approximately \$2.1 million over a 20 year period.

https://www.deq.virginia.gov/home/showpublisheddocument/8388/637540063402870000

In January 2021, a 36" primary force main on 16th street in Newport News suffered a major line break resulting in approximately 29 million gallons of raw sewage being released into Growing Area 56. An emergency closure was put in place on 1/5/21 that restricted parts of several growing areas which included portions of Growing Area 62. The impacted waters

Shoreline Survey # 062 Page 5

reverted to their previous classification status by 4/13/21. Water quality and shellfish tissue samples were evaluated at multiple locations before the closure was lifted.

In addition to the Shoreline Sanitary Survey, the Chuckatuck Creek and Brewers Creek Watersheds are a part of an enhanced pollution source assessment study. Stormwater and sewer conveyance pipes and outfall locations were reviewed in GIS layers made available by the City of Suffolk and Hampton Roads Sanitation District. Stormwater outfalls and conveyance points were identified to visit onshore under both dry and wet weather conditions with water samples collected when water was present. These targeted sample collections were analyzed for enterococcus, a fecal indicator bacterium, as well as the molecular marker gene HF183 which may indicate the presence of recent human-source fecal pollution. The enhanced pollution assessment study is ongoing at the time of this report.

Information in this report is gathered by and primarily for use by the Division of Shellfish Safety, Virginia Department of Health, in order to fulfill its responsibilities of shellfish growing area supervision and classification. However, the data are made available to various agencies participating in shellfish program coordinated activities or other interested parties.

Copies of VPDES permits and inspections are available at the Department of Environmental Quality. A directory and interactive map are available via the internet at https://www.deq.virginia.gov/permits-regulations/permits/water/surface-water-virginia-pollutant-discharge-elimination-system and https://www.deq.virginia.gov/permits-regulations/permits/water/surface-water-virginia-pollutant-discharge-elimination-system and https://geohub-vadeq.hub.arcgis.com/pages/Water%20Datasets

Copies of Bacteriological, Hydrographic and Shellfish Closure data are available at the area office for review. Copies of the current condemnation notices and maps are available via the Internet at https://www.vdh.virginia.gov/environmental-health/environmental-health-services/shellfish-safety/

This report lists only those properties which have a sanitary deficiency or have other environmental significance. *"DIRECT"* indicates that the significant activity or deficiency has a direct impact on shellfish waters.

SECTION B: SEWAGE POLLUTION SOURCES

| | GA # | Field # | Inspection Date | Deficiency or Pollution Type | Latitude | Longitude | Pollutant Remarks | Septic System Type | Structure Type | Contact | Overall Site Remarks | Locality | DSS Staff | Date of Correction | Correction Notes |
|------|---------|------------|--------------------|---------------------------------|-----------|------------|--|--------------------------|-------------------|---------|--|------------------|--------------|-----------------------|--|
| 2098 | 62 | CC2 | 11/1/2022 | POTENTIAL POLLUTION | 36.970750 | -76.547924 | Prior 2011 survey report indicated cracked septic lid with sanitary notice issued on 1/9/11. Unable to make contact with property owner and could not verify if repair was made. | | Dwelling | N | Visited property on 11/1/22 unable to make contact with owner. | Isle of Wight | СТ | | |
| 2105 | 62 | E30 | 11/1/2022 | POTENTIAL POLLUTION | 36.947131 | -76.515822 | Prior report listed Laundry waste discharging from buried green garden hose into private lake with Sanitary Notice Issued on 2/7/11. Unable to make contact. | | Dwelling | N | Dwelling - 2 story brown frame. | Isle of Wight | EY | | Unable to verify if previous deficiency was corrected. |

Shoreline Survey # 062

SECTION C: NONSEWAGE WASTE SITES

| | GA # | Field # | Inspection Date | Deficiency or Pollution Type | Latitude | Longitude | Pollutant Remarks | Septic System Type | Structure Type | Contact | Overall Site Remarks | Locality | DSS Staff |
|------|---------|------------|--------------------|--------------------------------------|-----------|------------|---|--------------------------|-------------------|---------|---|------------------|--------------|
| 2120 | 62 | FM3 | 1/31/2023 | INDUSTRIAL WASTES, indirect | 36.884346 | -76.560030 | Observed one 1000 gallon diesel tank and two 3000 gallon liquid fertilizer tanks with berms. | | Agri | Y | Cotton Plains Farm | Suffolk | FM |
| 2123 | 62 | LS2 | 11/7/2022 | INDUSTRIAL WASTES, indirect | 36.921833 | -76.533500 | Agricultural farm. Tanks for diesel fuel present. | | Agri | Y | | Isle of Wight | LS |
| 2103 | 62 | E28 | 11/1/2022 | SOLID WASTE DUMPSITE, indirect | 36.961818 | -76.526870 | Prior 2011 survey listed property as having 4 dumpsters and a RV. | | | N | Not able to access property due to gate across end of driveway. | Isle of Wight | EY |
| | | | | | | | | | | | | | |

SECTION D: BOATING ACTIVITY

| | GA # | Field # | Inspection Date | Deficiency or Pollution Type | Latitude | Longitude | Pollutant Remarks | Septic System Type | Structure Type | Contact | Overall Site Remarks | Locality | Boating Activity Type | Number of Wet Slips | NUM BOATS <26' | NUM BOATS >26' | Evidence of Live- Aboards | DSS Staff |
|------|---------|------------|--------------------|---------------------------------|-----------|------------|---|--------------------------|-------------------|---------|---|----------|-----------------------------|---------------------------|----------------------|----------------------|---------------------------------|--------------|
| 3088 | 62 | G985 | 3/3/2023 | BOATING ACTIVITY | 36.912735 | -76.500442 | Restricted access. Restrooms available for staff. Pumpout exempt. | NA | Marine | Y | Volvo Penta. Research and development facility, no service, no inhabited boats. | Suffolk | Marina | 32 | 0 | 0 | N | |
| 2122 | 62 | E24 | 3/30/2023 | BOATING ACTIVITY | 36.907167 | -76.525722 | Private Community Boat Ramp | NA | Marine | | Private Community Boat Ramp. | Suffolk | Under Surveillance | 0 | 0 | 0 | N | EY |
| 2110 | 62 | G924 | 4/24/2023 | BOATING ACTIVITY | 36.920559 | -76.493004 | | | Marine | Ν | Dock in disrepair. LHD lists facility as closed. | Suffolk | Under Surveillance | 0 | 0 | 0 | Ν | IG |
| 2111 | 62 | G971 | 3/13/2023 | BOATING ACTIVITY | 36.916585 | -76.494375 | Primarily workboats. | NA | Marine | N | | Suffolk | Under Surveillance | 9 | 0 | 0 | Ν | IG |
| 3087 | 62 | G983 | 3/3/2023 | BOATING ACTIVITY | 36.914810 | -76.498048 | | Privy | Marine | | Inspected shellfish facility. | | Under Surveillance | 7 | 0 | 0 | Ν | IG |

SECTION E: CONTRIBUTES ANIMAL POLLUTION

| | GA # | Field # | Inspection Date | Deficiency or Pollution Type | Latitude | Longitude | Pollutant Remarks | Septic System Type | Structure Type | Contact | Overall Site Remarks | Locality | DSS Staff |
|------|---------|------------|--------------------|---|-----------|------------|---|--------------------------|-------------------|---------|---|------------------|--------------|
| 2115 | 62 | G2A | 1/5/2023 | CONTRIBUTES ANIMAL POLLUTION, direct | 36.899980 | -76.521054 | 9 Cattle with creek access. Manure worked into soil 2-3 times per year with drag. | | | Y | 25 acres of pasture shared. | Suffolk | IG |
| 2097 | 62 | CC1 | 11/7/2022 | CONTRIBUTES ANIMAL POLLUTION, indirect | 36.983531 | -76.541546 | 2 horses present in fenced pasture. | | | N | | Isle of Wight | СТ |
| 2099 | 62 | CC3 | 11/7/2022 | CONTRIBUTES ANIMAL POLLUTION, indirect | 36.974321 | -76.535952 | 4 horses present in fenced pasture. | | | N | | Isle of Wight | СТ |
| 2100 | 62 | CC4 | 11/7/2022 | CONTRIBUTES ANIMAL POLLUTION, indirect | 36.971607 | -76.534524 | 2 horses present in fenced pasture. | | | N | | Isle of Wight | СТ |
| 5027 | 62 | E25 | 11/1/2022 | CONTRIBUTES ANIMAL POLLUTION, indirect | 36.963502 | -76.529037 | 30 chickens on property. | | | Y | | Isle of Wight | EY |
| 5030 | 62 | E26 | 11/1/2022 | CONTRIBUTES ANIMAL POLLUTION, indirect | 36.962086 | -76.532119 | 2 ponies fenced in on property. | | | N | | Isle of Wight | EY |
| 5029 | 62 | E27 | 11/1/2022 | CONTRIBUTES ANIMAL POLLUTION, indirect | 36.962165 | -76.539690 | Kennels inside fenced in backyard with dogs and cats and other animals. | | | N | | Isle of Wight | EY |
| 5028 | 62 | E29 | 11/1/2022 | CONTRIBUTES ANIMAL POLLUTION, indirect | 36.962728 | -76.536732 | 10-15 chickens fenced in on property. | | | N | | Isle of Wight | EY |
| 2121 | 62 | FA4 | 1/5/2023 | CONTRIBUTES ANIMAL POLLUTION, indirect | 36.898291 | -76.532155 | Present at time of survey were 4 horses in pasture. Gated-no access to property. Manure is used as a fertilizer. | | Agri | N | Fair Oaks Stable | Suffolk | FM |
| 2119 | 62 | FA5 | 3/3/2023 | CONTRIBUTES ANIMAL POLLUTION, indirect | 36.885338 | -76.532595 | Present at time of survey were 2 horses in pasture. Manure is left on ground. No contact made. | | Agri | N | | Suffolk | FM |
| 4990 | 62 | G1A | 11/4/2022 | CONTRIBUTES ANIMAL POLLUTION, indirect | 36.908677 | -76.500414 | 2 fenced in horses. | | | N | | Suffolk | IG |
| 4991 | 62 | G2 | 1/5/2023 | CONTRIBUTES ANIMAL POLLUTION, indirect | 36.877623 | -76.552512 | 5 horses in fence. | | | N | | Suffolk | IG |
| 4992 | 62 | GA3 | 1/25/2023 | CONTRIBUTES ANIMAL POLLUTION, indirect | 36.900071 | -76.545731 | 2 Horses in fence. | | | N | | Isle of Wight | IG |
| 4993 | 62 | G4 | 1/25/2023 | CONTRIBUTES ANIMAL POLLUTION, indirect | 36.900963 | -76.532361 | 2 horses in fence. | | | N | | Isle of Wight | IG |
| 2106 | 62 | LS3 | 11/7/2022 | CONTRIBUTES ANIMAL POLLUTION, indirect | 36.928962 | -76.502719 | 2 horses observed in fenced pasture. | | Dwelling | N | | Isle of Wight | LS |
| 2108 | 62 | LS5 | 11/7/2022 | CONTRIBUTES ANIMAL POLLUTION, indirect | 36.925670 | -76.504692 | 11 horses observed in fenced pastures. | | Dwelling | N | | Suffolk | LS |
| 5048 | 62 | TE11 | 12/21/2022 | CONTRIBUTES ANIMAL POLLUTION, indirect | 36.883779 | -76.533075 | 5 horses present at time of survey in fenced pasture. | | | N | 5 horses at time of survey in fenced pasture. | Suffolk | TE |
| | | | | | | | | | | | | | |

SUMMARY

Growing Area # 062 Chuckatuck Creek 22 May 2023

SECTION B: SEWAGE POLLUTION SOURCES 1. SEWAGE TREATMENT FACILITIES

- 0 DIRECT None.
- <u>0</u> INDIRECT None.
- 0 B.1. TOTAL

2. ON-SITE SEWAGE DEFICIENCIES – Correction of deficiencies in this section is the

responsibility of the local health department.

- 0 CONTRIBUTES POLLUTION, DIRECT None.
- 0 CONTRIBUTES POLLUTION, INDIRECT None.
- 0 CP (Kitchen or Laundry Wastes), DIRECT None.
- 0 CP (Kitchen or Laundry Wastes), INDIRECT None.
- 0 NO FACILITIES, DIRECT None.
- 0 NO FACILITIES, INDIRECT None.
- 0 B.2. TOTAL

3. POTENTIAL POLLUTION – Periodic surveillance of these properties will be maintained

to determine any status change. 2 – POTENTIAL POLLUTION – # CC2, E30

SECTION C: NON-SEWAGE WASTE SITES 1. INDUSTRIAL WASTE SITES

- 0 DIRECT None.
- <u>2</u> INDIRECT # FM3, LS2
- 2 C.1. TOTAL

2. SOLID WASTE DUMPSITES

- 0 DIRECT None.
- <u>1</u> INDIRECT # E28
- 1 C.2. TOTAL

3. STORMWATER OUTFALLS

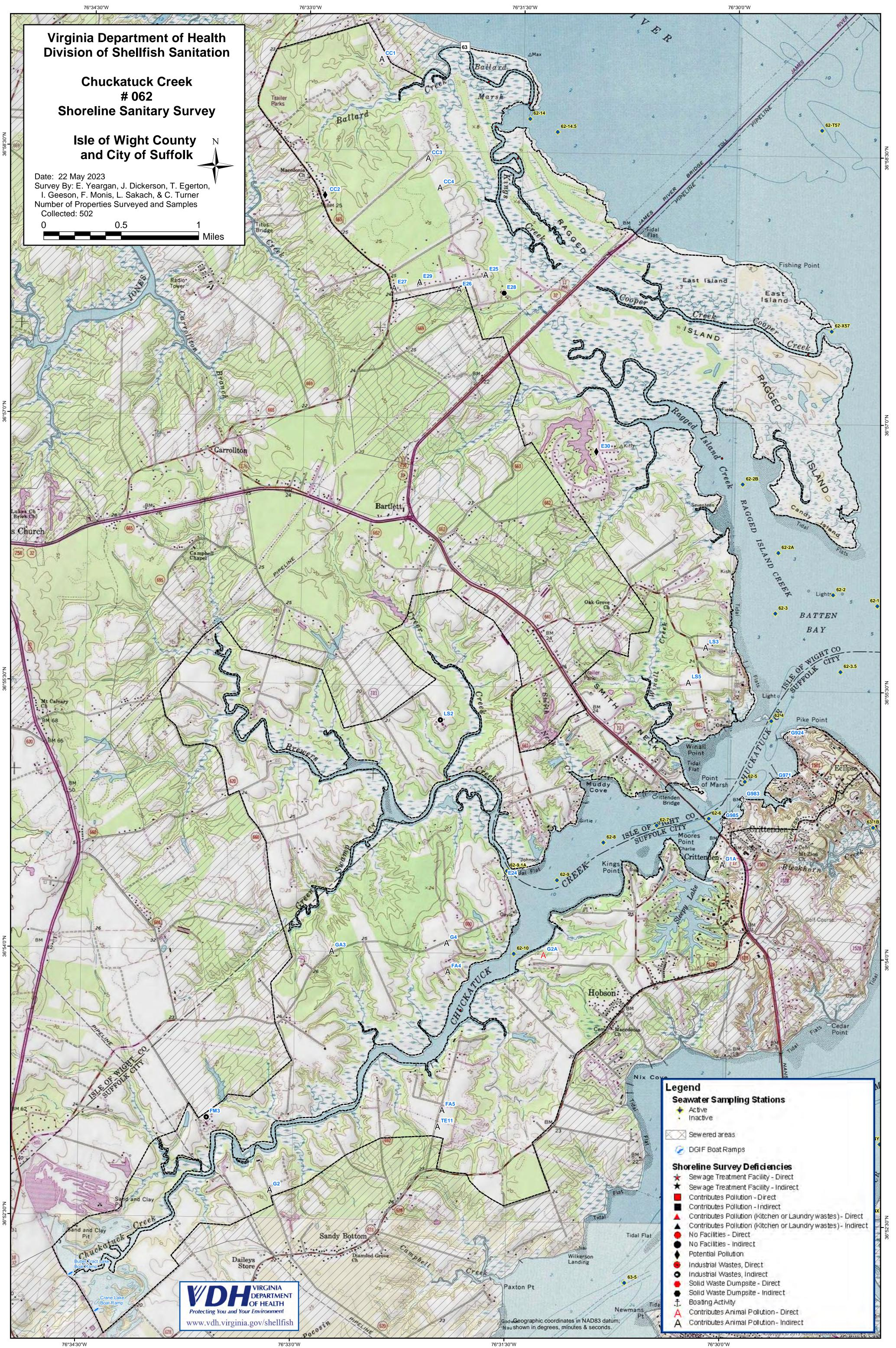
- 0 DIRECT None.
- 0 INDIRECT None.
- 0 C.3. TOTAL

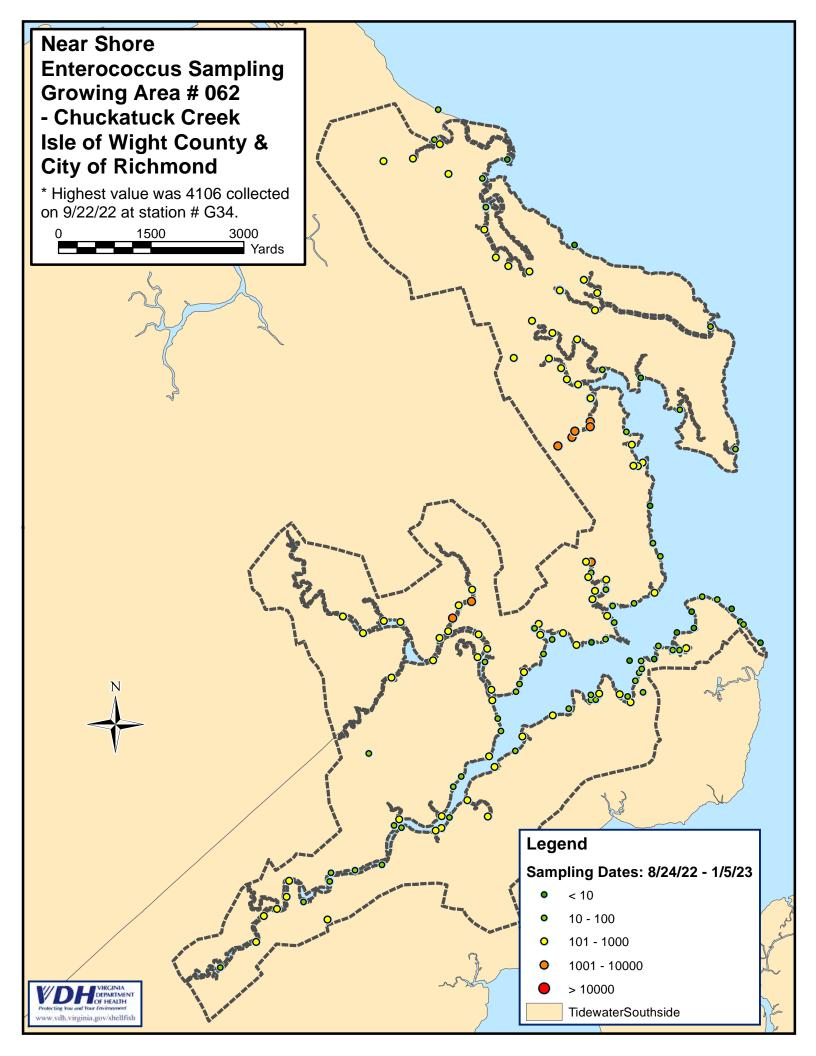
SECTION D: BOATING ACTIVITY

- 1 MARINAS # G985
- 4 UNDER SURVEILLANCE # E24, G924, G971, G983
- 5 D. TOTAL

SECTION E: CONTRIBUTES ANIMAL POLLUTION

- 1 DIRECT # G2A
- <u>16</u> INDIRECT # CC1, CC3, CC4, E25, E26, E27, E29, FA4, FA5, G1A, G2, GA3,
- G4, LS3, LS5, TE11
- 17 E. TOTAL





GA62: Chuckatuck Creek Microbial Source Tracking

